

Semi-Annual Report October 2011

Table of Contents

Introduction	1
Letter from the Chair	2
Completed Street Bond Projects Map	3
2011 Street Bond Projects	4
Arterial/Utility Match	4
Residential	11
Local Improvement District (LID)	12
Appendixes	
Appendix A	13
Appendix B (Pending)	14

Introduction

Since the 10-Year Street Bond program was approved by voters in 2004, it has been overseen by the Citizen Streets Advisory Commission (CSAC). To keep the faith with the voters that the Bond funds are spent rehabilitating Spokane streets, members of the Commission have limited the scope of Street Bond projects to the costs directly associated with rehabilitating the street curb-to-curb. The Commission provides two reports to the Mayor, City Council, and citizens of Spokane by April and October of each year; the April report includes financial and project information while the October report highlights the completed projects for that construction year.

Citizen Streets Advisory Commission Members:

Dallas Hawkins Stanley Stirling Phil Barto Donna Jilbert Max Kuney Kathy Miotke Gary Proctor Hal Ellis	Chair Vice Chair Comm. Assembly Liaison	Insurance Broker, Self Employed Principal Emeritus, Taylor Engineering, Inc. Management Consult., Barto Fleet Engineering Srvs. Owner, LaDona's Beauty Salon President, Max J. Kuney Co. Chair, Five Mile Prairie Neighborhood Association Community Volunteer Community Volunteer
Ann Deasy	Staff Liaison to CSAC	Public Information Coordinator, City of Spokane

Committee members' terms of service are included as Appendix A.

The following table gives an overview of how many miles of streets, and which category of streets have been repaired to date under the 10-Year Street Bond program.

Program Category	Total Miles	Miles Repaired to Date	Percent of Total Miles
Arterial	49	38.1	78%
Residential	50	30.8	62%
Utility Match	7	3.3	47%
Local Improvement District (LID)	14	5.8	41%
TOTAL	110	78	71%

Letter from the Chair

To The Mayor, City Council and the Citizens of Spokane:

This letter is provided as part of the semi annual report from the Citizen Streets Advisory Commission (CSAC) Chairman to the Mayor, City Council, and interested citizens. These reports as well as monthly meetings are part of the commission's oversight of the 10-Year Street Bond Program to repair Spokane's streets. Spokane voters approved the current street repair program in 2004, and since then, CSAC has remained committed to advancing the program to rehabilitate the streets identified within the stated time frame and budget.

In the past few years, some project bids have come in lower than the engineer's estimate. This trend once again continued in 2010, although more projects are being completed much closer to the originally estimated cost, and in some instances projects have exceeded the budgeted estimate due to unforeseen circumstances. Additionally, helped create and sustain family wage jobs for the local community. These jobs generate income that is spent locally and provides additional tax revenue for the City and County to help stimulate our regional economy. Because the national and regional economy has been slow to fully recover, construction bids have remained relatively low. As the economy improves, construction costs will continue to rise and we anticipate that our conservative approach will have served us well.

The advisory group of citizens is made up of two members from each district and one member appointed at-large. We are now into our seventh year of oversight and reporting. We work with staff to insure that the best engineering practices, materials and design standards are utilized. Our goal remains, to make recommendations and to support decisions that will result in the rehabilitation of the greatest possible number of street miles.

The Complete Streets concept continues to be a focus of the City. City staff is considering a Complete Street ordinanace and policy. The goal of Complete Streets is to better accommodate all users of the street systems and all modes of transportation.

While the members of the Street Commission support these efforts, funding to add items such as bicycle of pedestrian elements remains challenging and not all requests for enhancements to basic street repair can be accommodated for a variety of financial and regulatory reasons. Since the current Street Bond program is dedicated to street rehabilitation, we will continue to do our best, along with the City Council and the Design Advisory Committee, to help secure funding sources outside of the Bond to cover the costs of these additional facilities. The Street Commission will continue to fulfill the original goal of the Bond program to repair Spokane streets, which was approved by the citizens of Spokane.

Additionally, members of the Citizen Streets Advisory Commission continue to support legislative and community efforts to regulate, limit or tax the use of studded tires in the State of Washington. There is clear evidence that the use of studded tires directly cause damage to our local and regional road systems. While we recognize that efforts to restrict or tax studded tires remains unpopular in eastern Washington, CSAC is convinced that studded tires provide very little if any additional safety or utility while they continue to cause significant and measurable damage to our streets.

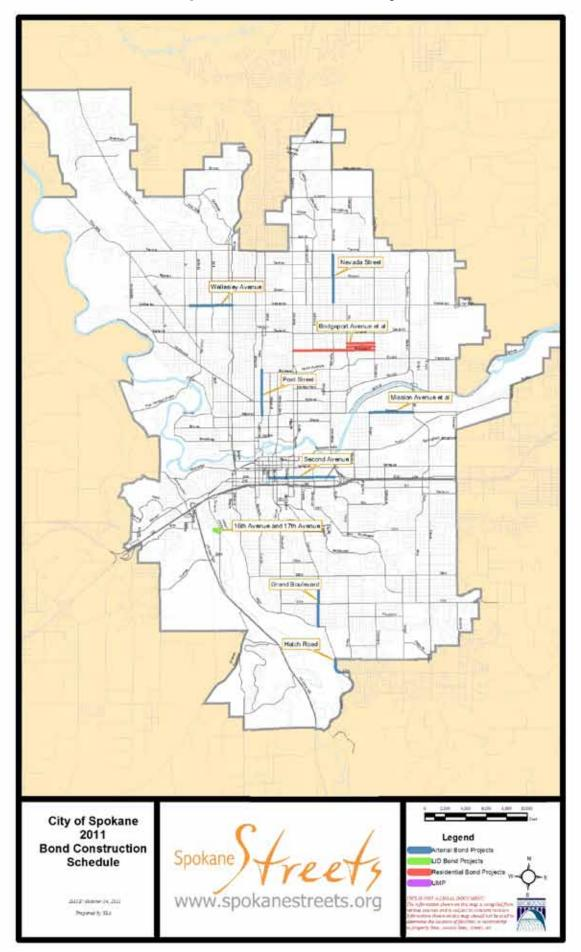
This spring the Street Commission will begin a dialogue with the Administration and Staff concerning a campaign to establish a new street repair initiative to take us beyond 2013. We recognize that efforts to create the next program must begin soon if we hope to continue rehabilitating Spokane streets. A panel of interested stakeholders should be formed later this year to begin to raise money for a new street bond campaign.

It is critical that the City of Spokane also focus its efforts to improve and enhance the street maintenance program so that streets rehabilitated in recent years will be properly maintained. It should be noted that this program rehabilitates roughly one-third of the streets, which require reconstruction or significant repair. This work should be continued on a perpetual basis if we plan to maintain our streets.

It is my pleasure to continue to serve as the Chair of the Citizen Streets Advisory Commission. I would like to thank all of the members of the Street Commission who continue to give their time and many talents to this effort.

Dallas Hawkins Chairman Citizen Streets Advisory Committee

Completed Street Bond Projects



2011 Highlights & Accomplishments

ARTERIAL

Arterial street rehabilitation entails removing existing asphalt and unsuitable sub-base curb-to-curb and replacing it with new material using state-of-the-art technology so the roadways will not require rehabilitation for many years to come.

Below are the seven arterial Street Bond projects that were completed or substantially completed in 2011:

- Grand Boulevard from 29th Avenue to High Drive;
- Hatch Road from 57th Avenue to 54th Avenue/Perry Street;
- Mission Avenue from Hamilton Street to Greene Street;
- Post Street from Maxwell Avenue to Cleveland Avenue;
- Nevada Street from Broad Avenue to Decatur Avenue;
- Second Avenue from Howard Street to Arthur Street; and
- Wellesley Avenue from Milton Street to Ash Street.

Grand Boulevard from 29th Avenue to High Drive

 ✓ On Time Project #2009101 Construction Start: May 2011 Completed: September 2011

The project was a full depth curb-to-curb rehabilitation of Grand Boulevard from 29th Avenue to High Drive. The project also included replacing the sewer main, funded by the Wastewater Department.

Grand Boulevard from 29th Avenue to High Drive



Hatch Road from 57th Avenue to 54th Avenue

✓ On Time
Project #2008112
Construction Start: April 2011
Completed: June 2011

The project was a full depth curb-to-curb rehabilitation of Hatch Road from 57th Avenue/Perry Street intersection to 54th Avenue inluding new curbs and sidewalks, and bike lane and turn lane. The bike lane and sidewalks were federally funded.

Hatch Road from 57th Avenue to 54th Avenue



Before



Mission Avenue from Hamilton Street to Greene Street

✓ On Time
Project #2009103
Construction Start: May 2011
Completed: September 2011

The project was a full depth curb-to-curb rehabilitation of Mission Avenue from the west end of the bridge to Greene Street; Mission Avenue from Hamilton Street to the west end of the bridge will be a combination of full depth rehabilitation and a grind and overlay. Part of the street was repaired using Utility Match funds, and part of the street was repaired as part of the Mission Avenue Water Transmission Main project using Water Department funds.

Mission Avenue from Napa Street to Greene Street



Nevada Street from Broad Avenue to Decatur Avenue


✓ On Time
Project #2010122
Construction Start: July 2011
Completed: October 2011

The project was a full depth curb-to-curb rehabilitation of Nevada Street from Broad Avenue to Decatur Avenue.

Nevada Street from Broad Avenue to Decatur Avenue



Before



Post Street from Maxwell Avenue to Cleveland Avenue

✓ On Time
Project #2008116
Construction Start: June 2011
Completed: August 2011

The project was a full depth curb-to-curb rehabilitation of Post Street from Maxwell Avenue to Cleveland Avenue.

Post Street from Maxwell Avenue to Cleveland Avenue








Second Avenue from Howard Street to Arthur Street

✓ On Time
Project #2009100
Construction Start: March 2011
Completed: September 2011

The project was a full depth curb-to-curb rehabilitation of Second Avenue from Howard Street to Arthur Street included replacing sewer and water mains, and upgrading the traffic signals, funded by the Water and Wastewater Departments and safety funds.

Second Avenue from Arthur Street to Howard Street





Wellesley Avenue from Milton Steet to Ash Street

✓ On Time
Project #2008182
Construction Start: July 2011
Completed: September 2011

The project was a full depth curb-to-curb rehabilitation of Wellesley Avenue from Milton Street to Ash Street.

Wellesley Avenue from Ash Street to Milton Street





RESIDENTIAL

Residential street rehabilitation entails removing the existing asphalt and unsuitable sub-base from curb-to-curb and uses both full depth replacement and grind and overlay depending on the specific needs of the project.

Below is the residential Street Bond project that was completed or substantially completed in 2011: • Bridgeport Avenue from Division Street to Crestline Street.

Bridgeport Avenue from Division Street to Crestline Street

Project #2010111 Construction Start: August 2011 Completed: November 2011

The project was a full depth curb-to-curb rehabilitation of Bridgeport Avenue from Division Street to Crestline Street and the following residential streets, including Courtland Avenue from Perry Street to Crestline Street; and Glass Avenue from Perry Street to Crestline Street.

Bridgeport Avenue from Division Street to Crestline Street



LOCAL IMPROVEMENT DISTRICT (LID)

There are more than 40 miles fo unpaved streets in the City of Spokane. The 10-Year Street Bond Program includes \$10 million under the Local Improvement District (LID) Program to help pay for paving 14 miles of those streets. The program:

- Provides 1/3 funding for frontage streets (which experience a 14% formation failure rate) and an increased funding level for sie streets (side streets experience and 86% formation failure rate), not to exceed 50% cumulative for any project. Residents are responsible for paying remaining costs through direct assessment.
- Gives qualified owner-occupants of properties adjacent to the paving project assistance of 50%, 75%, or 100%. The additional funding assistance depends on income and family size, using the annually adjusted HUD Section 8 income limits.

There were two LIDs that were paved in 2011:

• 16th and 17th Avenues from Chestut Street to Inland Empire Way.

LOCAL IMPROVEMENT DISTRICT

16th Avenue and 17th Avenue from Chestnut Street to Inland Empire Way

✓ On Time
Project #2009048
Construction Start: April 2011
Completed: July 2011

The project paved 16th and 17th Avenue from Chestnut Street to Inland Empire Way and installed curbs and sidewalks.

16th Avenue from Chestnut Street to Inland Empire Way



APPENDIX A

CSAC Member Districts and Terms:

Members:	Representing:	Terms:
Phil Barto	District 3	12/31/16
Dallas Hawkins	District 2	12/31/12
Donna Jilbert	District 1	12/31/12
Gary Proctor	District 3	12/31/14
Max Kuney	District 2	12/31/14
Kathy Miotke	At Large	12/31/16
Stan Stirling	District 1	12/31/16
Hal Ellis	Liaison to Community Assembly	

APPENDIX B

Will be distributed at a later date.